

Land For Sale

ACREAGE:

LOCATION:

230.02 Acres, m/l

Marshall County, IA



Property Key Features

- 2 Miles West of Marshalltown
- 199.93 FSA/Eff. Crop Acres with a 68.5 CSR2
- Great Opportunity to Own a Large Tract of Marshall County Farm Ground

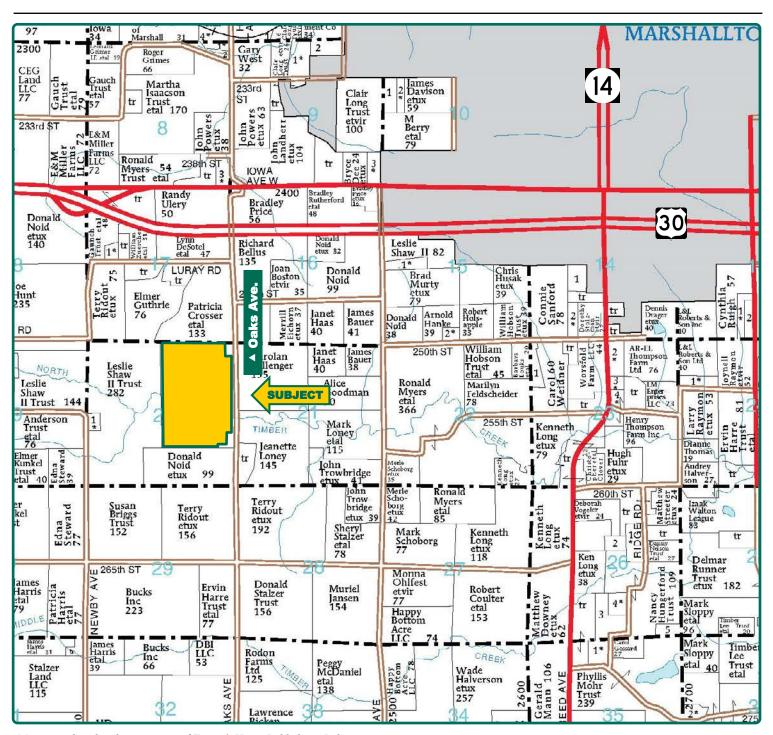
Matt Vegter Licensed in IA MattV@Hertz.ag **515-382-1500** 415 S.11th St./ PO Box 500 Nevada, IA 50201-0500 www.Hertz.ag

REID: 000-3507-01



Plat Map

Timber Creek Township, Marshall County, IA



Map reproduced with permission of Farm & Home Publishers, Ltd.



Aerial Photo

230.02 Acres



FSA/Eff. Crop Acres: 199.93
CRP Acres: 15.3
Corn Base Acres: 104.2
Bean Base Acres: 17.1
Soil Productivity: 68.5 CSR2

Property Information 230.02 Acres, m/l

Location

From Marshalltown: go 2 miles west on Hwy. 30 and head south on Oaks Ave., the farm is 1½ mile south on the west side of the road.

Legal Description

NE¹/₄, except acreage site, and NW¹/₄ SE¹/₄, Lot 3 of subdivision in the NE¹/₄ SE¹/₄, all in Section 20, T-83-N, R-18-W of the 5th P.M. (Timber Creek Township)

Price & Terms Price Reduced

- **◆**\$1,658,800 \$1,575,637
- \$7,607.47/acre \$6,850/acre
- 10% down upon acceptance of offer; balance due in cash at closing

Possession

As agreed upon

Real Estate Tax

Taxes Payable 2019 - 2020: \$6,575 Net Taxable Acres: 230.02 Tax per Net Taxable Acre: \$28.58

FSA Data

Farm Number 2880, Tract 1889 FSA/Eff. Crop Acres: 199.93 CRP Acres: 15.3 Corn Base Acres: 104.2 Corn PLC Yield: 116 Bu.

Bean Base Acres: 17.1 Bean PLC Yield: 37 Bu.

CRP Contracts

There are 15.3 acres enrolled in a CP-21 contract that pays \$3,985 annually and expires 9/30/2022.

Soil Types/Productivity

Primary soils are Tama, Shelby and Colo Clay Loams. CSR2 on the FSA/Eff. crop acres is 68.5. See soil map for detail.

Land Description

Level to moderately steep

Buildings/Improvements

None

Drainage

Natural, plus some tile. Maps available.

Water & Well Information

None known

Comments

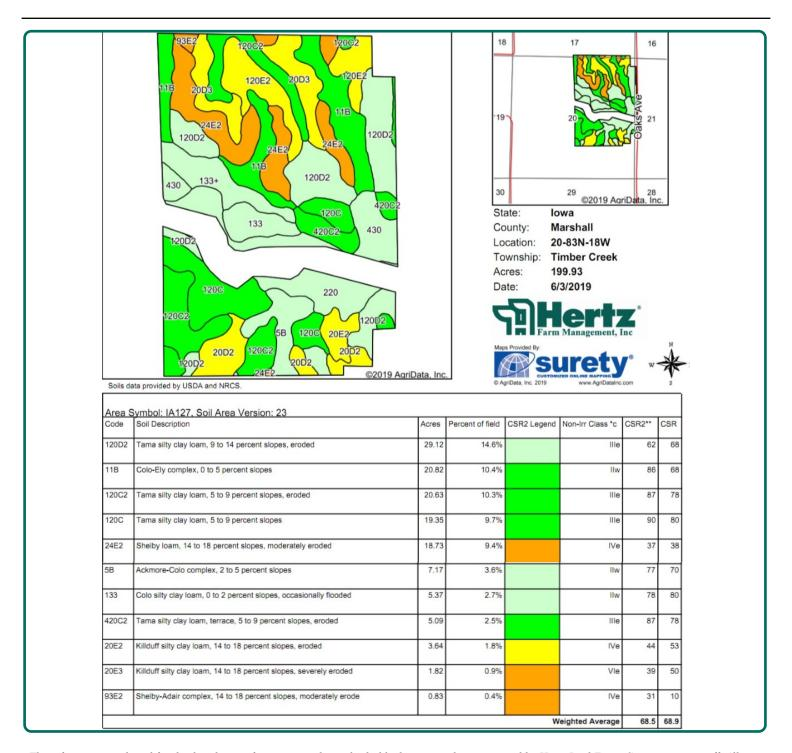
Great opportunity to own a large tract of Marshall County farm ground.

Matt Vegter
Licensed in IA
MattV@Hertz.ag



Soil Map

199.83 FSA/Eff. Crop Acres



The information gathered for this brochure is from sources deemed reliable, but cannot be guaranteed by Hertz Real Estate Services or its staff. All acres are considered more or less, unless otherwise stated. All property boundaries are approximate.

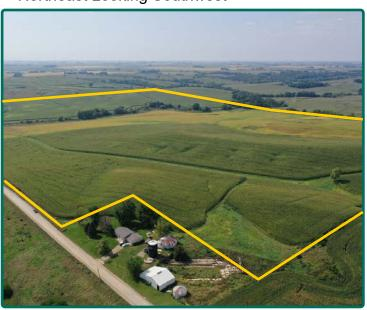


Property Photos

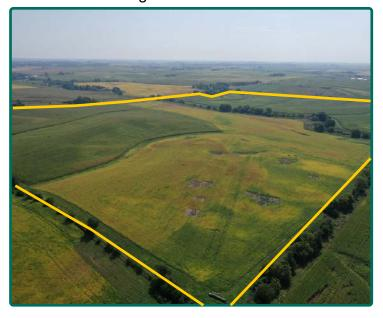
Southeast Looking Northwest



Northeast Looking Southwest



Northwest Looking Southeast



South Looking North





Make the Most of Your Farmland Investment

- Real Estate Sales and Auctions
- Professional Buyer Representation
- Professional Farm Management
- Certified Farm Appraisals